PUBLIC SCOPING MEETING for the NORTHEAST-SOUTHWEST ARTERIAL CONNECTOR PROJECT ENVIRONMENTAL IMPACT REPORT

SEPTEMBER 5 AND 6, 2018

FORT ORD REUSE AUTHORITY AND DENISE DUFFY & ASSOCIATES, INC.





MEETING OVERVIEW

- Introductions
- Proposed Project Overview
- Environmental Review Process
- Purpose of Scoping Meeting
- Public Comments
- Charrette

Introductions

Project Background

- Base Reuse Plan 1997
 Transportation Network
- 1997, 2005, and 2017 Traffic Studies
- 2012 Preliminary Initial Study Checklist

Project Purpose and Objectives

The purpose of the proposed project is to make improvements to the on-site former Fort Ord transportation system necessary to reduce future traffic congestion along Highway 1, 12th Street (now Imjin Parkway), Blanco Road, and the Del Monte/2nd/General Jim Moore Boulevard corridor while maintaining valued recreational, cultural, and natural resources, consistent with the Reuse Plan Final EIR and Development and Resource Management Plan.

 20 objectives to implement project purpose

Preliminary Project Screening Analysis

Purpose

- Identify and recommend a project to be analyzed as the proposed project in the environmental review process that:
 - meets most of the approved goals and objectives
 - is potentially feasible
- First step in identifying potential alternatives

Preliminary Project Screening Analysis

Screening Criteria

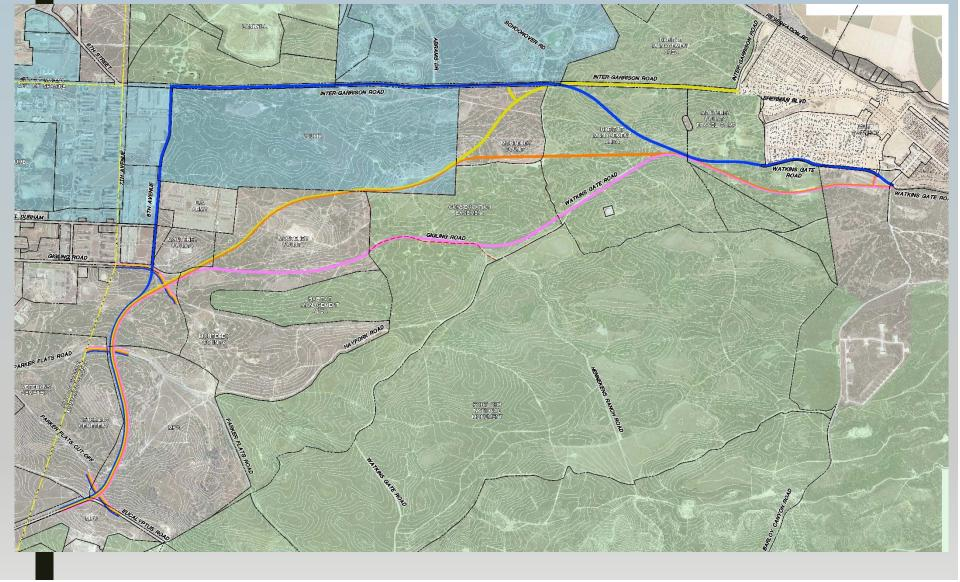
- First Tier meet underlying project purpose
- Second Tier potentially feasible
 - Legal, regulatory, technical, economic, and environmental
 - ROW, FONM, Regulatory Permitting
- Third Tier of those that passed, three additional environmental factors were considered
 - Widening Reservation Road East Garrison Dr to Watkins Gate
 - Widening Inter-Garrison Schoonover to East Garrison Dr
 - Conservation Easement parcel

Preliminary Project Screening Analysis

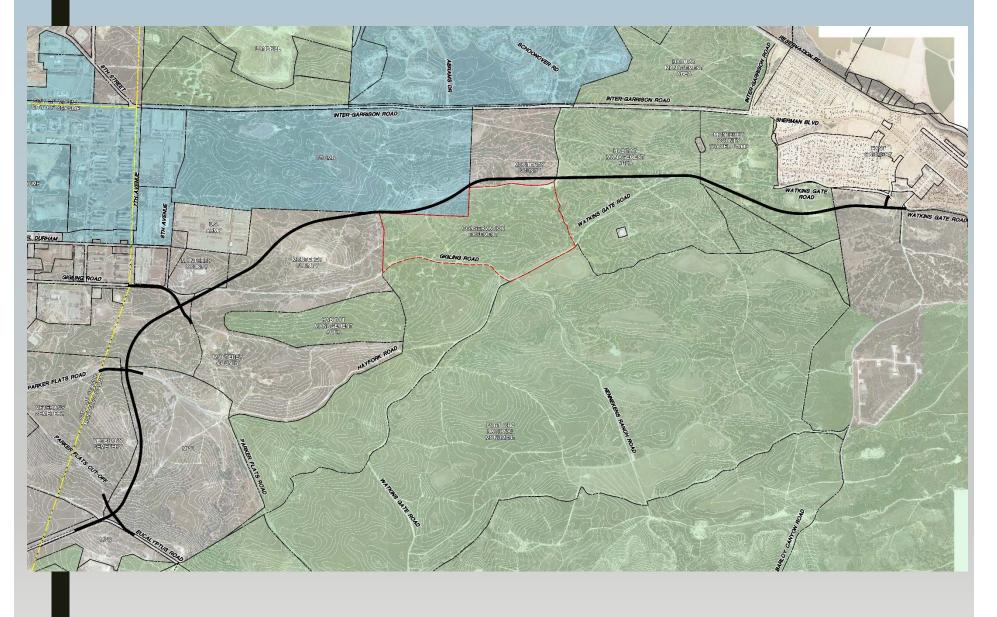
Results

- Identified 41 potential projects
- 4 potential projects passed to Third Tier
- Orange alignment recommended as proposed project
- Other 3 potential projects should be considered as alternatives
- 3 potential project components should also be considered
 - Increased Carpool Opportunities
 - Replace stop signs/signals on GJM with roundabouts
 - Park-N-Ride Lots, Shuttle/Bus systems

Potential Projects Analyzed in Third Tier



Proposed Alignment



Proposed Project

- Approximately 4.5 miles
- Extends from Eucalyptus Road to Watkins Gate Road
- 2-Lane Arterial Roadway
- Bicycle and Pedestrian Facilities
- Recreational Improvements
- Intersection Improvements
- Utilities

For More Information FORA's Website & Project Site: <u>http://www.fora.org</u> <u>http://www.fora.org/connector</u>

Email Notification List

- <u>connector@fora.org</u>
- Community Engagement Plan
- Preliminary Project Screening Memo

Relevant Documents

Environmental Review Process

Purpose & Requirements of CEQA

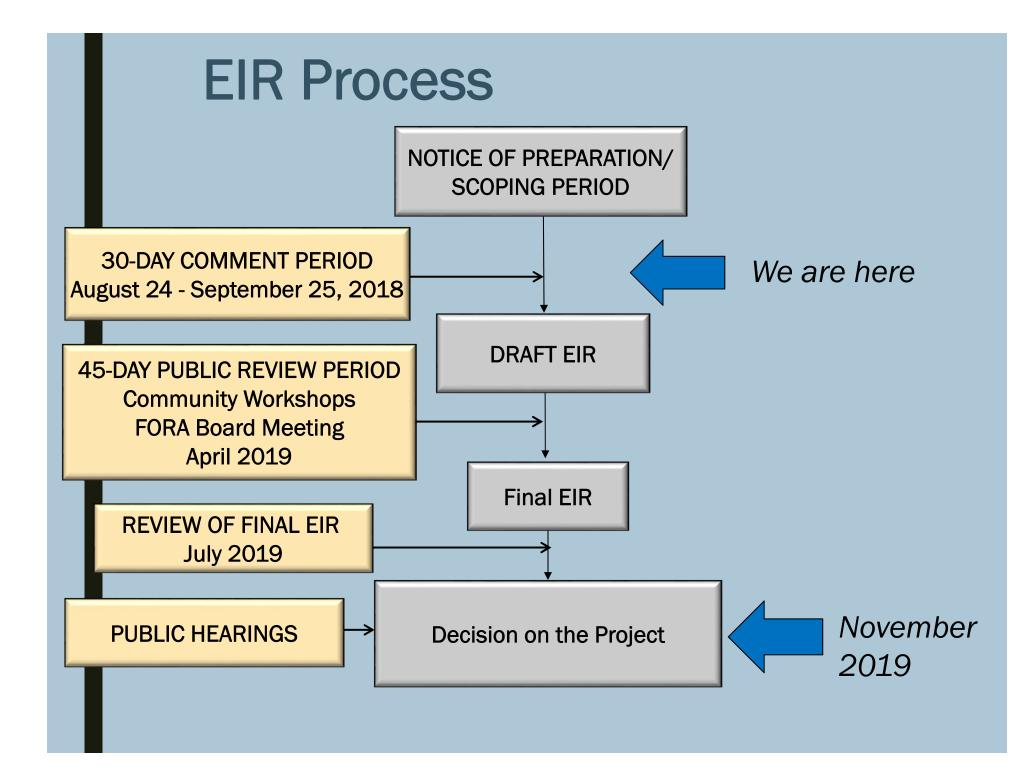
- Inform decision-making
- Identify ways to avoid or reduce environmental damage
- Prevent significant damage to environment
- Public disclosure
- Public Participation



Environmental Review Process

Environmental Impact Report Purpose

- FORA is the Lead Agency
- Disclose and evaluate the potentially significant environmental impacts
- Identify mitigation measures to lessen or avoid impacts
- Identify and evaluate reasonable alternatives that may lessen one or more potentially significant impacts



Notice of Preparation & Scoping

Purpose of Today's Meeting

- 30-day public comment period for NOP review
- Solicit comments on the scope and content of the EIR
- Comments should identify:
 - Environmental issues or concerns
 - Reasonable alternatives & mitigation measures
 - Other issues related to the content of the EIR

Key Topics to be Addressed in EIR

- Aesthetics
- Air Quality
- Biological Resources
- Cultural Resources
- Geology/Soils
- Greenhouse Gas Emissions
- Hazards & Hazardous
 Materials
- Hydrology/Water Quality
- Land Use/Planning
- Noise
- Population/Housing

- Public Services
- Recreation
- Traffic
- Tribal Cultural Resources
- Utilities/Service Systems
- Alternatives
- Construction vs. Operational Impacts
- Direct and Indirect Adverse Impacts
- Cumulative
- Other CEQA-required issues

We want to hear from you!

- Oral and written comments accepted today
- Please provide written comments today or through September 25th at 5:00 PM
- All comments will be compiled and summarized
- Included and addressed in EIR



Comments on Scope of EIR

Comments Due: September 25, 2018, 5 PM

Ways to provide comment:

1. provide verbal comments today

- 2. transmit today on comment cards
- 3. email comments to connector@fora.org

4. mail in your comment to

Jonathan Brinkmann, Principal Planner, FORA 920 2nd Avenue, Suite A Marina, California 93933

Thank you for your interest and participation!

Public Comments

Charrette